

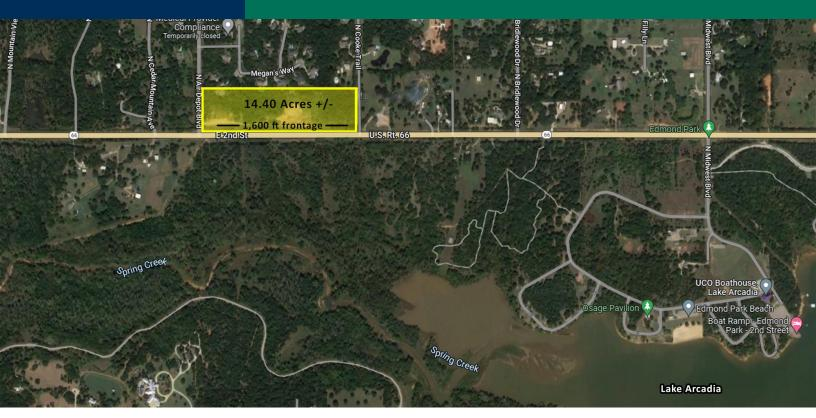
### Prime Commercial Land for Development

US Route 66 & N Air Depot Blvd Edmond, OK 73034



PHILLIP MAZAHERI, CCIM Retail Investment Sales 405.239.1221 pmazaheri@priceedwards.com priceedwards.com





#### **OFFERING SUMMARY**

Sale Price:	\$2,578,752

Lot Size: 14.4 Acres

Usable Size: 11.84 Acres

Price / SF Usable: \$5

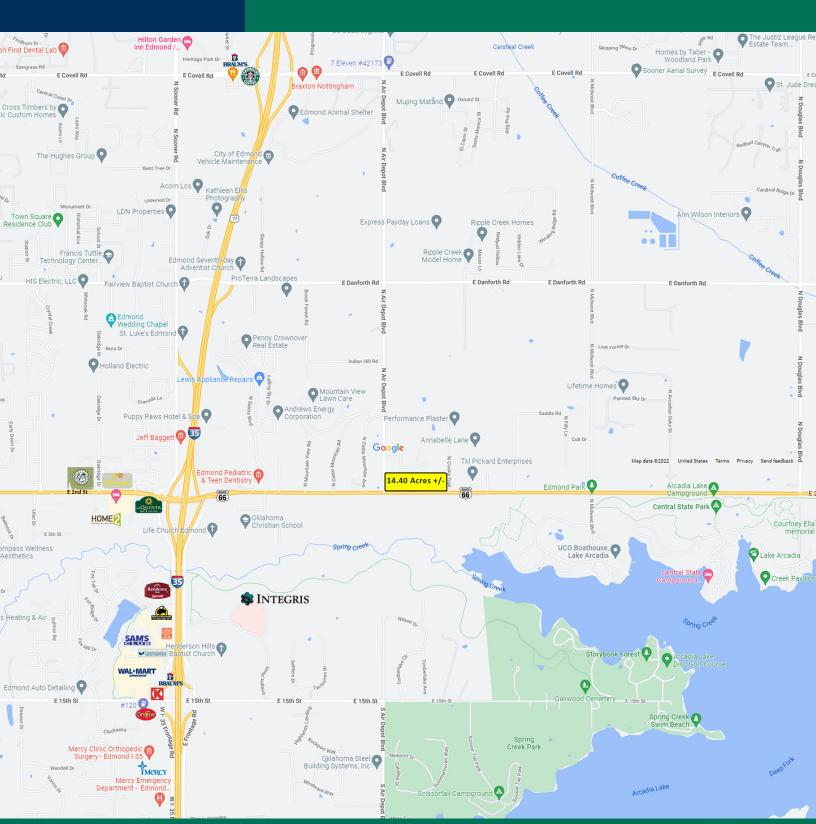
Frontage: 1,600 ft

#### **PROPERTY OVERVIEW**

Commercial land located across from Lake Arcadia for development is located on US Route 66 (2nd Street) between N Air Depot and N Cooke Traile, offering 1,600 feet frontage. The property is well positioned for office or retail development. All utilities are to the site with the exception of sewer, that could be brought to the site at Sellers expense.

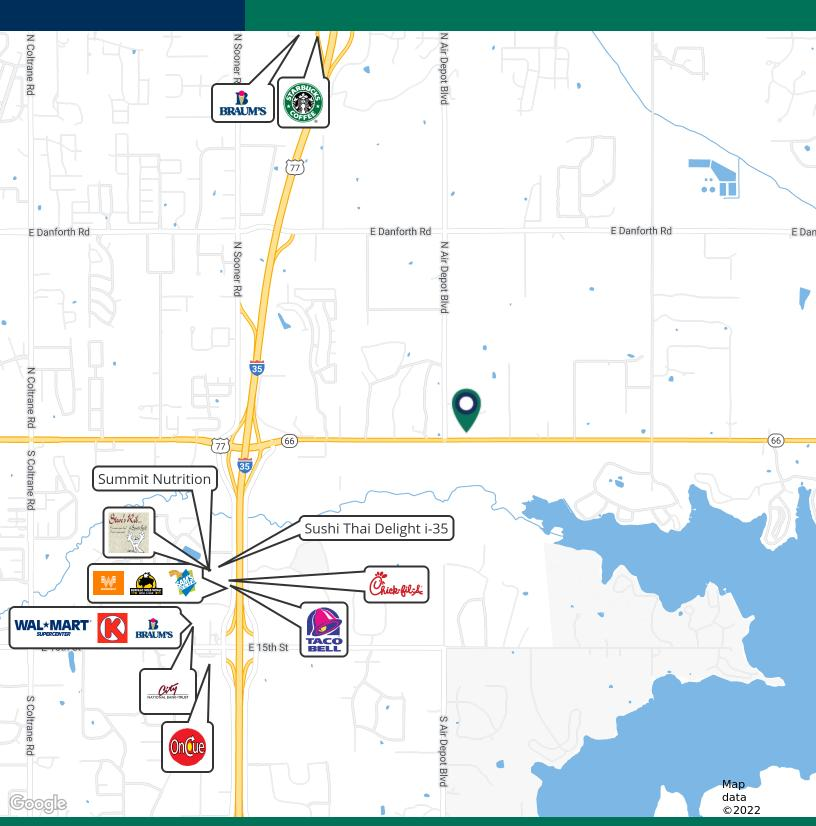
DEMOGRAPHICS	1 MILE	3 MILES	5 MILES
Total Households	235	7,181	26,570
Total Population	632	17,442	66,930
Average HH Income	\$301,817	\$156,562	\$121,299





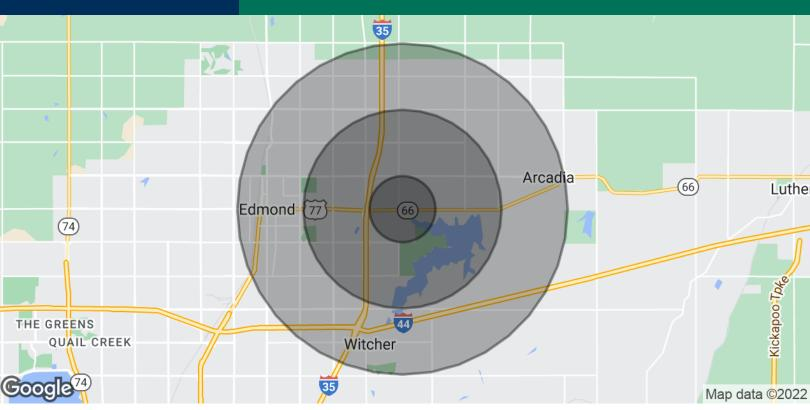
PHILLIP MAZAHERI, CCIM 405.239.1221 pmazaheri@priceedwards.com priceedwards.com





PHILLIP MAZAHERI, CCIM 405.239.1221 pmazaheri@priceedwards.com priceedwards.com





	1		Map data
POPULATION	1 MILE	3 MILES	5 MILES
Total Population	632	17,442	66,930
Average Age	50.9	43.2	38.3
Average Age (Male)	45.5	40.8	35.5
Average Age (Female)	51.5	43.8	40.0
HOUSEHOLDS & INCOME	1 MILE	3 MILES	5 MILES
Total Households	235	7,181	26,570
# of Persons per HH	2.7	2.4	2.5
Average HH Income	\$301,817	\$156,562	\$121,299
Average House Value	\$693,313	\$380,284	\$288,836
* Demographic data derived from 2020 ACS - US Census			
TRAFFIC COUNTS			
Route 66		east	12,997
I-35		north	57,900
I-35		south	67,100

PHILLIP MAZAHERI, CCIM 405.239.1221 pmazaheri@priceedwards.com priceedwards.com